

Melbourne Airport PSP Key Definitions

The Melbourne Airport Parking Signage Plan (this document) details the Landside Vehicle Parking Restrictions applicable to the entire Melbourne Aiport precinct, in accordance with Commonwealth consolidated regulations of the Airport (Control of On-Airport Activities) Regulations 1997, Pog 106BA. The restrictions outlined herein are applicable to all public and private vehicles, including moto cycles. Please review for designated locations as detailed below and outlined in the Key for each individual map drawing. The colours on the left indicate areas which are the subject of parking control devices. NO STOPPING AREA All roads within Melbourne Airport Precincts (see Drawing 1.0) are NO STOPPING areas except where signed. For security reasons ALL roads are (Control of On-Airport Activities) Regula subject to TOW AWAY provisions where vehicles are left unattended. for people with disabilities. **T**3 These areas are marked in red. **Authorised Vehicles Only** Melbourne Airport recognises and a Express Pick up / Drop off (Control of On-Airport Activities) Regula For security reasons, vehicles collecting or dropping off passengers at the front of the terminals must be attended at all times. Any vehicle left unattended will be **Permit Areas Only** subject to an immediate fine and may be towed away. Attended vehicles can only Melbourne Airport recognises and adhe remain in the pick-up/drop-off areas, which are marked in green, for a maximum (Control of On-Airport Activities) Regula of ONE MINUTE. Please note: Departures level (level one) is for drop off only. Ride Share Servic - Au horised **Bus Only - Permitted buses only** Public buses operate from the terminal to various areas in Melbourne. ONLY bus Melbourne Airport recognises and adhe (Control of On-Airport Act :3) Regula with appropriate permits are able to access the areas marked in dark purple. **POLICE Parking Only Bus Only - Approved buses only** Airport approved buses such as the SkyBus and Value Car Park (VCP) courtesy bus ONLY are able to access the areas marked in violet. **Pedestrian Walkway** مر walkways are Pedestrian cross... Taxi Rank - Restricted access a zebra crossing m a. Please be m Areas marked in yellow are taxi ranks only. ONLY registered taxis are able to access these areas. Clear signage, taxi ranks and Melbourne Airport traffic enter restricted c eas. coordinators are in place to help passengers on the next leg of their journey. **Loading Zones** Courier and delivery vehicles have de **UBER Rank - Restricted access** These areas are signed. Further detallis Areas marked in blue are uber ranks only. ONLY registered uber are able to access these areas. Clear signage, uber ranks and Melbourne Airport traffic Motorcycles are not permitted to park on coordinators are in place to help passengers on the next leg of their journey. entry/exit doors. Motorcycles that are po notice and may be towed away. *Please also refer to the parking maps to find out about Ring & Ride car park, disabled parking and airport parking for motorcycles and bicycles.

Aerial Boundaries Map

ALL PRECINCTS



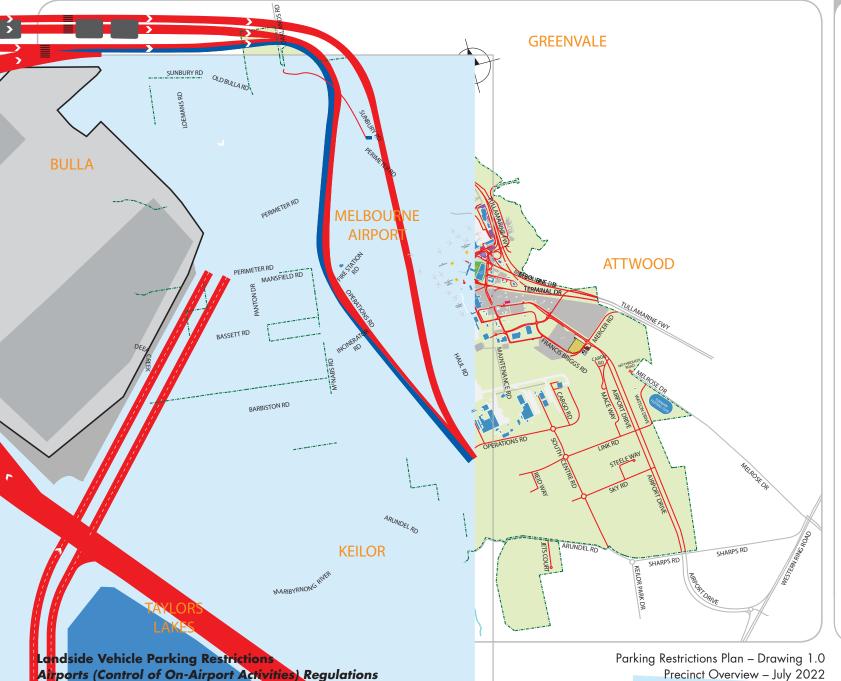
The colours on the left indicate areas which are the subject of parking control devices.

Airport precinct boundary The
Melbourne Airport precinct
consolidated regulations

NO STOPPING AREA
All roads marked in red are No
Stopping areas, except where
signed.

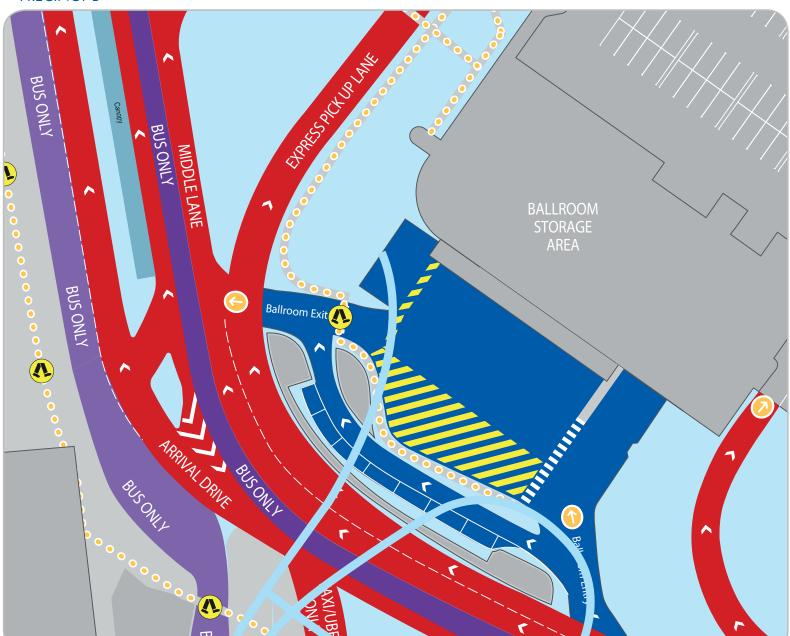
Parking infringement notices are issued by Australian Pacific Airports Melbourne (APAM) - the managers and operators of Melbourne Airport. APAM issue these parking infringement notices in accordance with the Airports (Control of On-Airport Activities) Regulations 1997.

Authorised vehicles only



The Ballroom Loading zone

PRECINCT B



Parking Restrictions Plan – Drawing 4.2 Pr cinct B Pallroom Loading Zone - July 2022 **KFY**

The colours on the left indicate areas which are the subject of parking control devices.



NO STOPPING AREA



Pedestrian Walkway



Bus Only – permitted buses only



Bus Only – approved buses only



Authorised vehicles only

All roads within Melbourne Airport precincts are NO STOPPING areas except where signed.
Applicable to all vehicles including motorcycles.
For security reasons ALL roads are subject to TOW AWAY provisions where vehicles and motorcycles are left unattended.

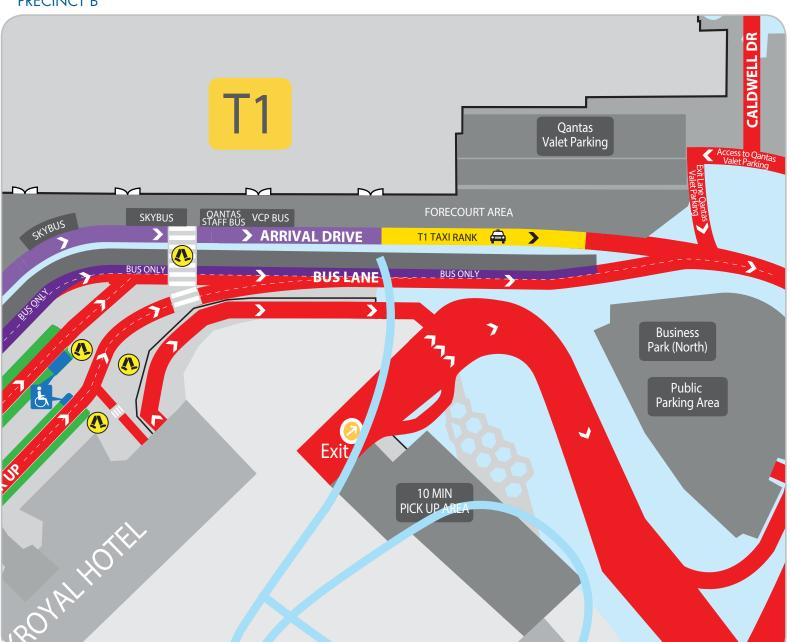


Landside Vehicle Parking Restrictios

Airports (Control of On-Airport Activities) Regulations

T1 Ground Level

PRECINCT B



KEY

The colours on the left indicate areas which are the subject of parking control devices.

no stopping area

1 min express public pick up

Bus Only – permitted buses only

Bus Only – approved buses only

Taxi Rank – restricted access

Disabled Pickup – 5 minutes

Pedestrian Walkway

Ride share

All roads within Melbourne Airport precincts are NO STOPPING areas except where signed.
Applicable to all vehicles including motorcycles.
For security reasons ALL roads are subject to TOW AWAY provisions where vehicles and motorcycles are left unattended.

Landside Vehicle Parking Restrictions
Airports (Control of On-Airport Activities) Regulations

Parking Restrictions Plan – Drawing 2.1 Precinct B T1 Ground Level – July 2022



PRECINCT B



The colours on the left indicate areas which are the subject of parking control devices.

no stopping area

1 min express public pick up

Bus Only – permitted buses only

Bus Only – approved buses only

Uber Rank – restricted access

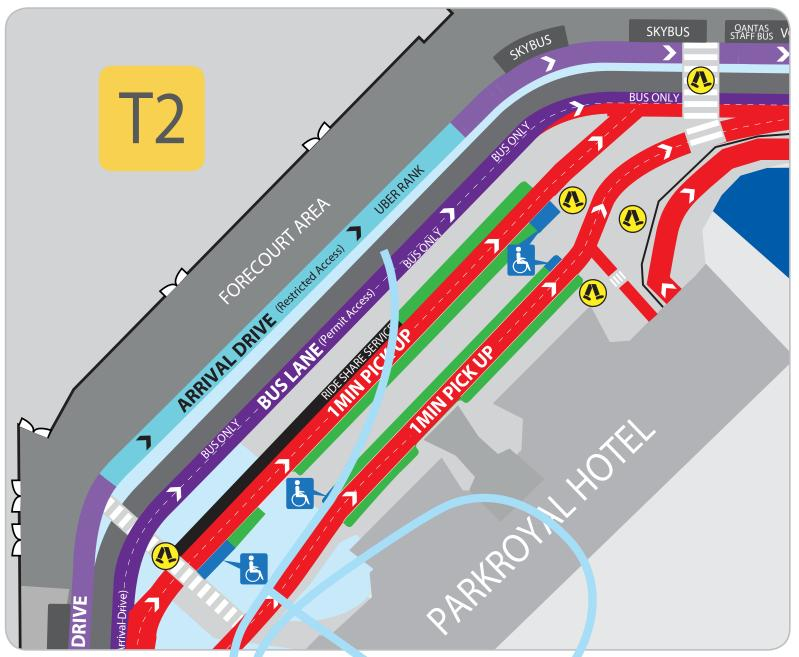
Authorised vehicles only

Ride Share Service – Authorised Vehicles Only

Disabled Pickup – 5 minutes

Pedestrian Walkway

All roads within Melbourne Airport precincts are NO STOPPING areas except where signed. Applicable to all vehicles including motorcycles. For security reasons ALL roads are subject to TOW AWAY provisions where vehicles and motorcycles are left unattended.



Landside Vehicle Parking Restrictions

Airports (Control of On-Airport Activities) Regulations

Parking Restrictions Plan – Drawing 2.2 Precinal R T2 Ground Level – July 2022





The colours on the left indicate areas which are the subject of parking control devices.





Bus Only – permitted buses only

Bus Only – approved buses only

Uber Rank – restricted access

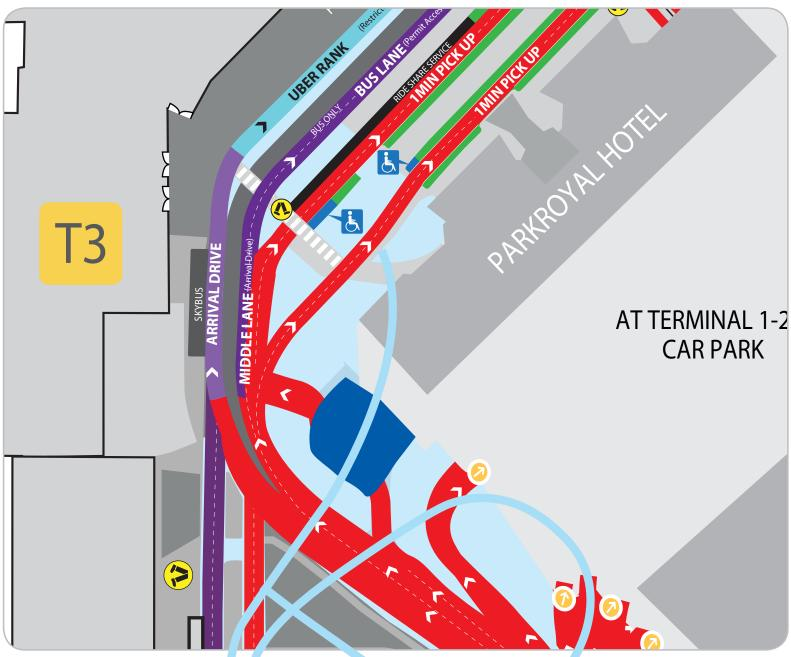
Authorised vehicles only

Ride Share Service – Authorised Vehicles Only

Disabled Pickup – 5 minutes

Pedestrian Walkway

All roads within Melbourne Airport precincts are NO STOPPING areas except where signed. Applicable to all vehicles including motorcycles. For security reasons ALL roads are subject to TOW AWAY provisions where vehicles and motorcycles are left unattended.



Landside Vehicle Parking Restrictions

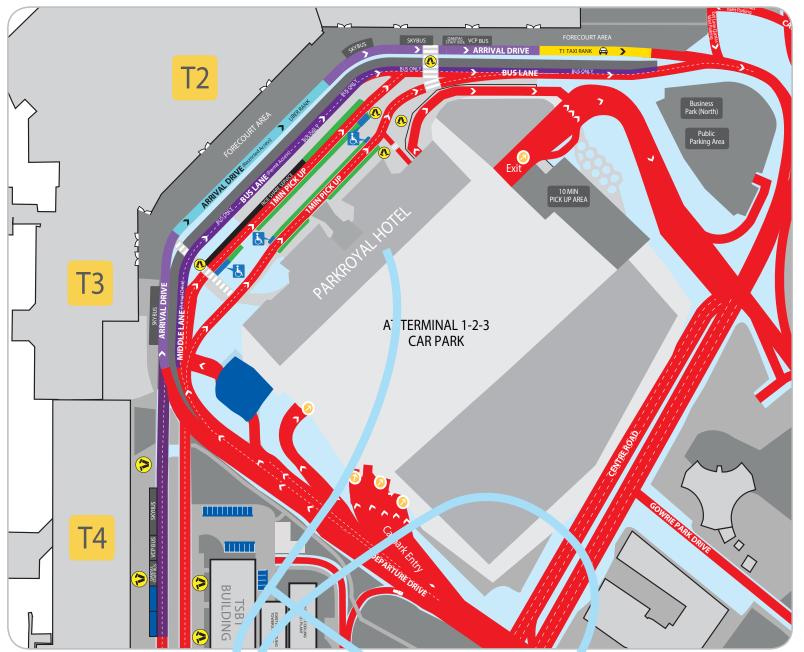
Airports (Control of On-Airport Activities) Regulations

Parking Restrictions Plan – Drawing 2.3 Precinct B T3 Ground Level – July 2022



T2 Ground Level (Expanded View)

PRECINCT B



Landside Vehicle Parking Restrictions
Airports (Control of On-Airport Activities) Regulations

Parking Restrictions Plan – Drawing 2.6
Precing & T2 Ground Level (Expanded) – July 2022



The colours on the left indicate areas which are the subject of parking control devices.



1 min express public pick up

Bus Only – permitted buses only

Bus Only – approved buses only

Taxi Rank – restricted access

Uber Rank – restricted access

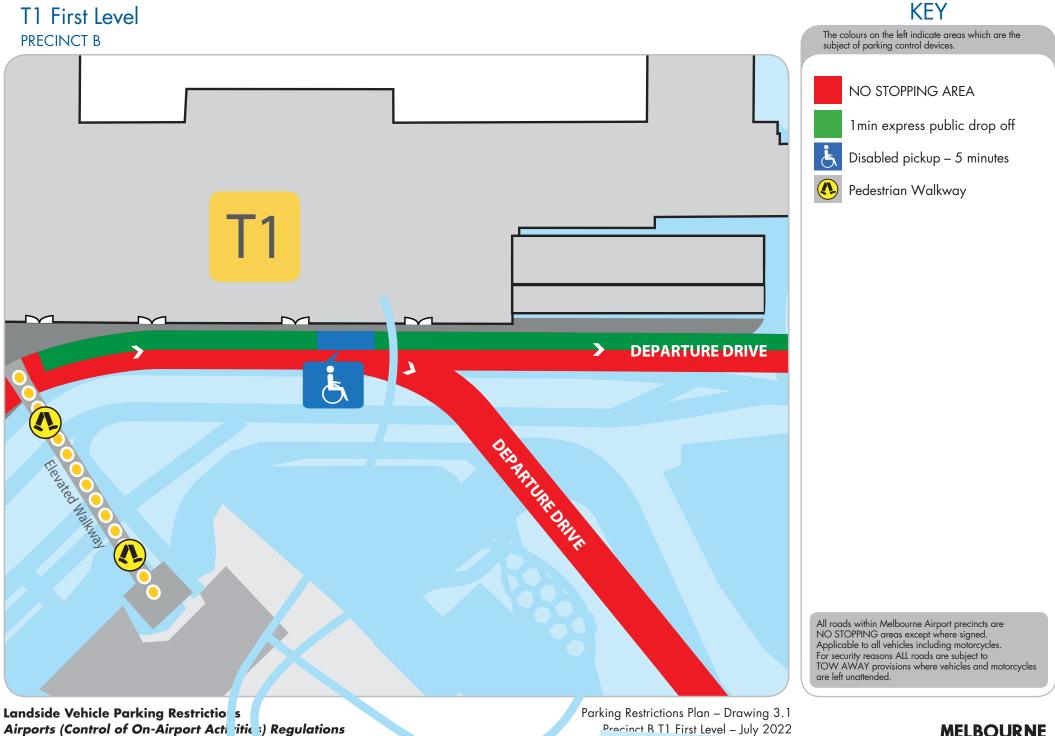
Authorised vehicles only

Ride Share Service – Authorised Vehicles Only

Disabled Pickup – 5 minutes

Pedestrian Walkway





AIDDODT



The colours on the left indicate areas which are the subject of parking control devices.



NO STOPPING AREA



1 min express public drop off



Disabled Drop Off – 5 minutes



Pedestrian Walkway



All roads within Melbourne Airport precincts are NO STOPPING areas except where signed.
Applicable to all vehicles including motorcycles.
For security reasons ALL roads are subject to TOW AWAY provisions where vehicles and motorcycles are left unattended.

Landside Vehicle Parking Restrictions
Airports (Control of On-Airport Activities) Regulations

Parking Restrictions Plan – Drawing 3.2 Precinct B T2 First Level – July 2022



T3 First Level

PRECINCT B



The colours on the left indicate areas which are the subject of parking control devices.



NO STOPPING AREA



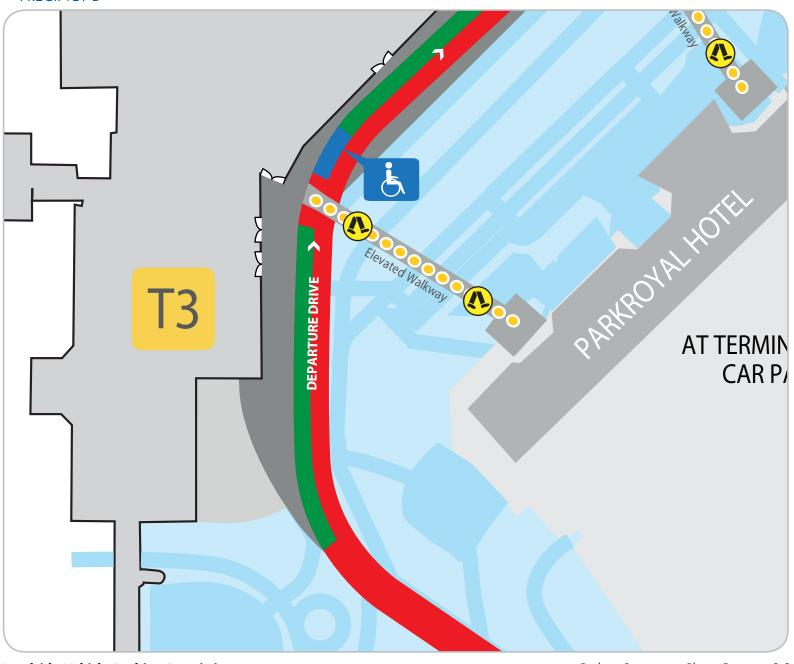
1 min express public drop off



Disabled Drop Off – 5 minutes



Pedestrian Walkway



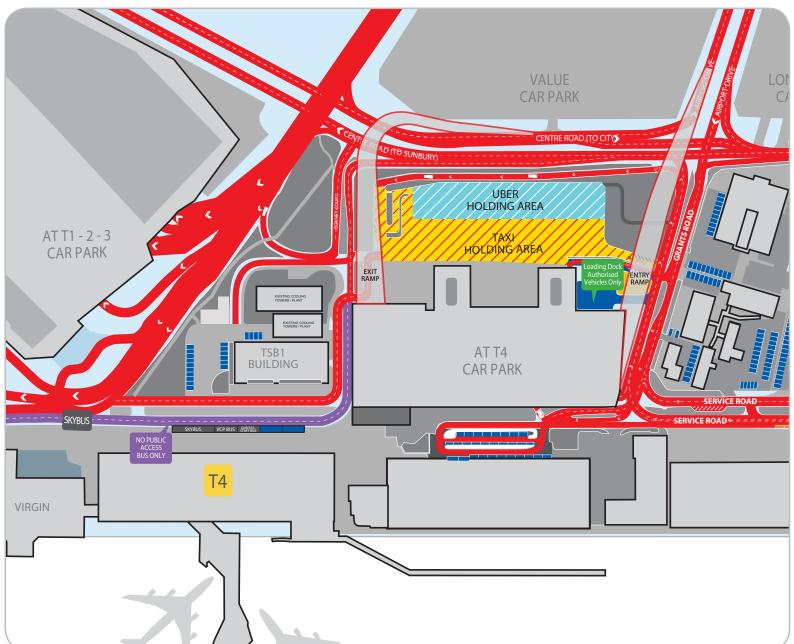
Landside Vehicle Parking Restrictions
Airports (Control of On-Airport Activities) Regulations

Parking Restrictions Plan – Drawing 3.3 Precinct B T3 First Level – July 2022

MELBOURNE AIRPORT

T4 AT Zone

PRECINCT B



Landside Vehicle Parking Restrictions
Airports (Control of On-Airport Activities) Regulations

Traffic flow Plan – Drawing 3 T4 AT Car Park and Zones – July 2022

KEY

The colours on the left indicate areas which are the subject of parking control devices.



NO STOPPING AREA



Bus Only – approved buses only



Taxi Rank – restricted access



UBER Rank – restricted access



Authorised vehicles only



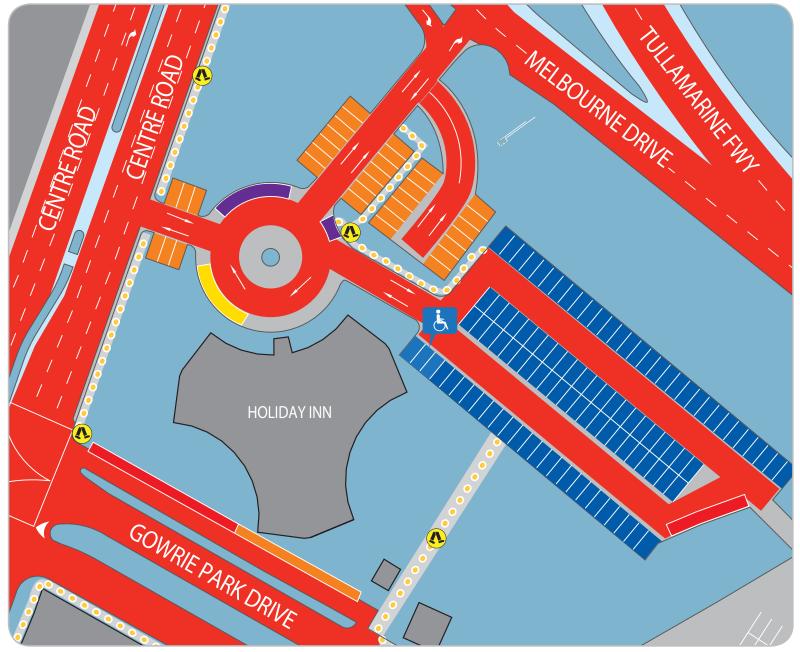
Taxi Holding Area



UBER Holding Area



Holiday Inn PRECINCT A





Parking Restrictions Plan – Drawing 4.0 Precinct A Holiday Inn – July 2022



The colours on the left indicate areas which are the subject of parking control devices.



NO STOPPING AREA



Bus Only



Disabled Parking



Taxi Rank - restricted access



bading Zone



Pedestrian Walkway



Authorised vehicles only



Permit Area Only



Francis Briggs Road Extension

PRECINCT C



KEY

The colours on the left indicate areas which are the subject of parking control devices.

NO STOPPING AREA

Taxi Holding Area

Rideshare Authorised vehicles only

VHA Authorised vehicles only

Permit Area Only

Disabled Pickup – 5 minutes

1 min express public drop off

All roads within Melbourne Airport precincts are NO STOPPING areas except where signed. Applicable to all vehicles including motorcycles. For security reasons ALL roads are subject to TOW AWAY provisions where vehicles and motorcycles are left unattended.

Landside Vehicle Parking Restrictions
Airports (Control of On-Airport Activities) Regulations

Parking Restrictions Plan – Drawing 4.4 Francis Briggs road extension – July 2022





The colours on the left indicate areas which are the subject of parking control devices.



NO STOPPING AREA



Disabled Parking



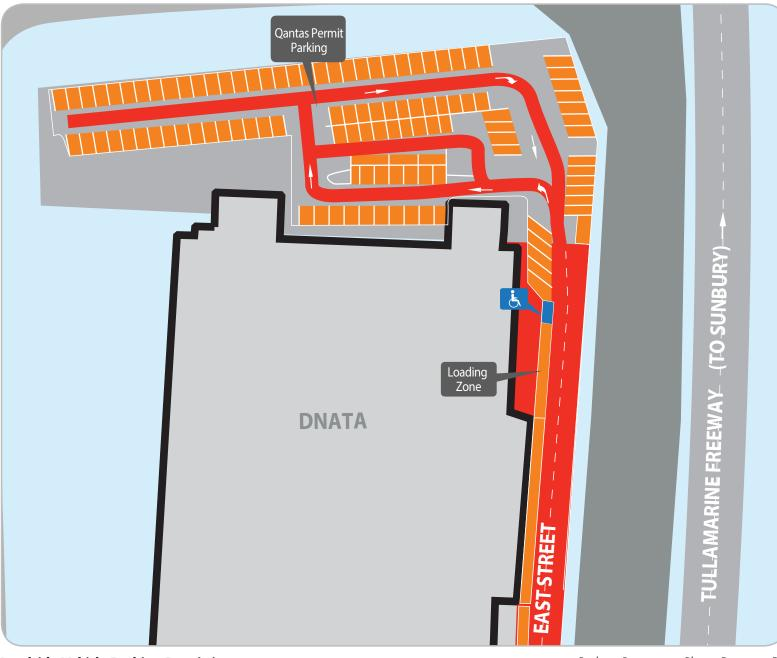
Permit Area Only



Pedestrian Walkway



bading Zone



Landside Vehicle Parking Restrictions
Airports (Control of On-Airport Activities) Regulations

Parking Restrictions Plan – Drawing 5.1 Qantas Catering – July 2022



Qantas Loading Dock

PRECINCT A



The colours on the left indicate areas which are the subject of parking control devices.



NO STOPPING AREA



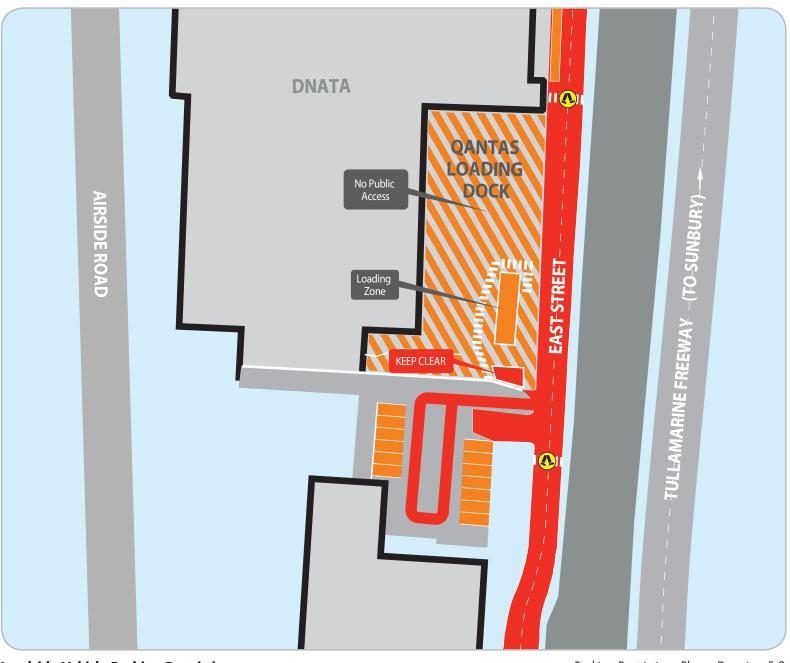
Permit Area Only



Pedestrian Walkway

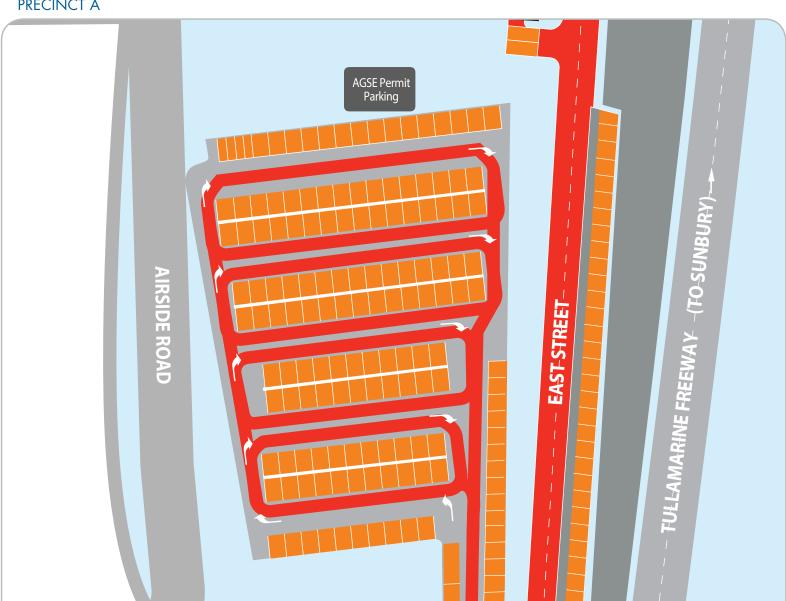


bading Zone



Qantas/AGSE Permit Parking

PRECINCT A





The colours on the left indicate areas which are the subject of parking control devices.



NO STOPPING AREA



Permit Area Only







Qantas Valet Parking PRECINCT A



The colours on the left indicate areas which are the subject of parking control devices.



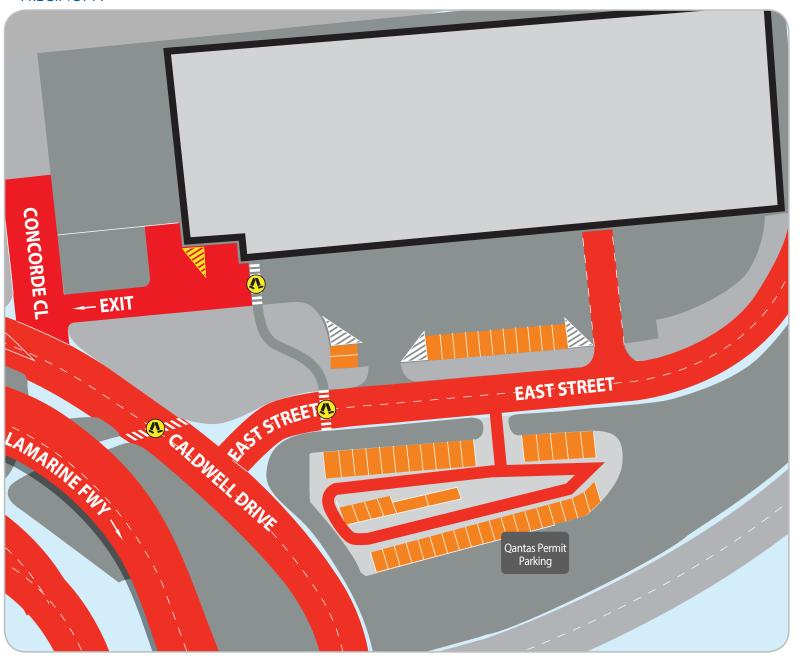
NO STOPPING AREA



Permit Area Only



Pedestrian Walkway

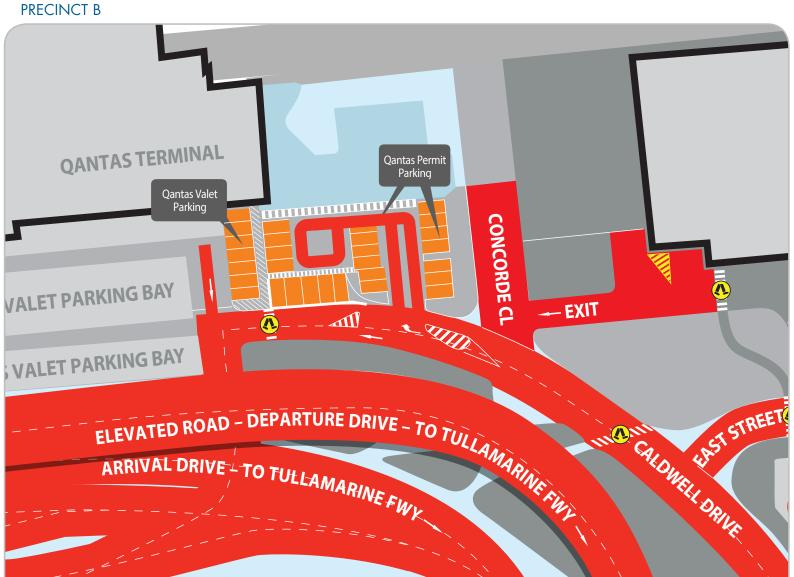


Landside Vehicle Parking Restrictions
Airports (Control of On-Airport Activities) Regulations

Parking Restrictions Plan – Drawing 5.5 QantasValet Parking – July 2022



Qantas Terminal Parking





The colours on the left indicate areas which are the subject of parking control devices.



NO STOPPING AREA



Permit Area Only



Pedestrian Walkway

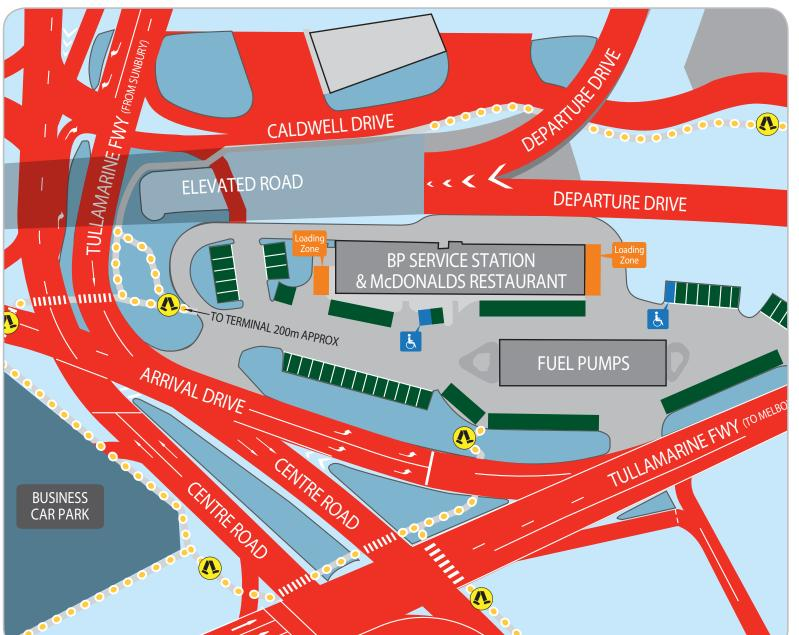






McDonalds & BP Parking

PRECINCT A





Parking Restrictions Plan – Drawing 4.0 McDonalds & BP Parking – July 2022



The colours on the left indicate areas which are the subject of parking control devices.



NO STOPPING AREA



Pedestrian Walkway



Disabled Parking – 30 minutes



30 minute Parking

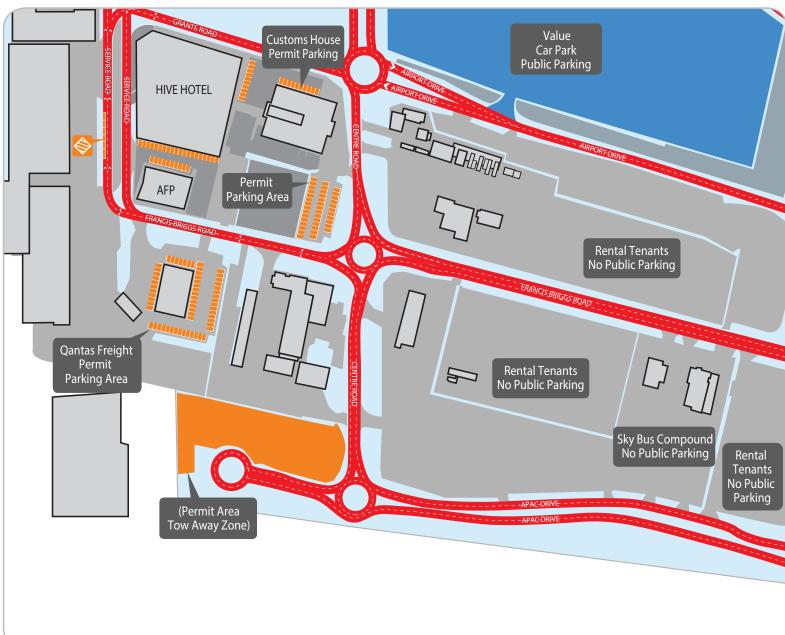


bading Zone – 15 minutes



Parking Areas

PRECINCT D





The colours on the left indicate areas which are the subject of parking control devices.









AT Terminal 1-2-3 Car Park - Ground Level

KEY

The colours on the left indicate areas which are the subject of parking control devices.



NO STOPPING AREA



Authorised vehicles only



2 min area



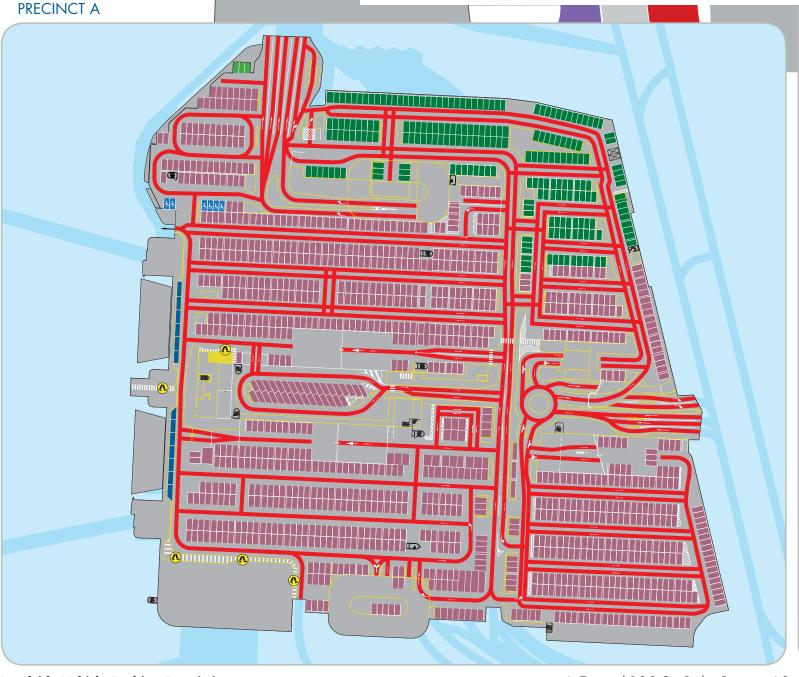
10 Min Pick Up Area



Rental Car Parking Bays



Disabled Parking



ATTERMOND 1-2-2 Car Park - First Level
PRESTRUCTURE - Car Park - First Level

KEY

The colours on the left indicate areas which are the subject of parking control devices.



NO STOPPING AREA



Disabled Parking



3hr Parking Area



Permit Zone

Note: Vehicles must park within marked bays only.

All roads within Melbourne Airport precincts are NO STOPPING areas except where signed. Applicable to all vehicles including motorcycles. For security reasons ALL roads are subject to TOW AWAY provisions where vehicles and motorcycles are left unattended.

Landside Vehicle Parking Restrictions
Airports (Control of On-Airport Activities) Regulations

At Termina 1-2-3 Car Park – Drawing 4.3 Multi Level Parking - First Level – July 2022

MELBOURNE AIRRORT AT Terminal 1-2-3 Car Park - Second Level PRECINCT A

KEY

The colours on the left indicate areas which are the subject of parking control devices.



NO STOPPING AREA



Disabled Parking

Note: Vehicles must park within marked bays only.

All roads within Melbourne Airport precincts are NO STOPPING areas except where signed. Applicable to all vehicles including motorcycles. For security reasons ALL roads are subject to TOW AWAY provisions where vehicles and motorcycles are left unattended.

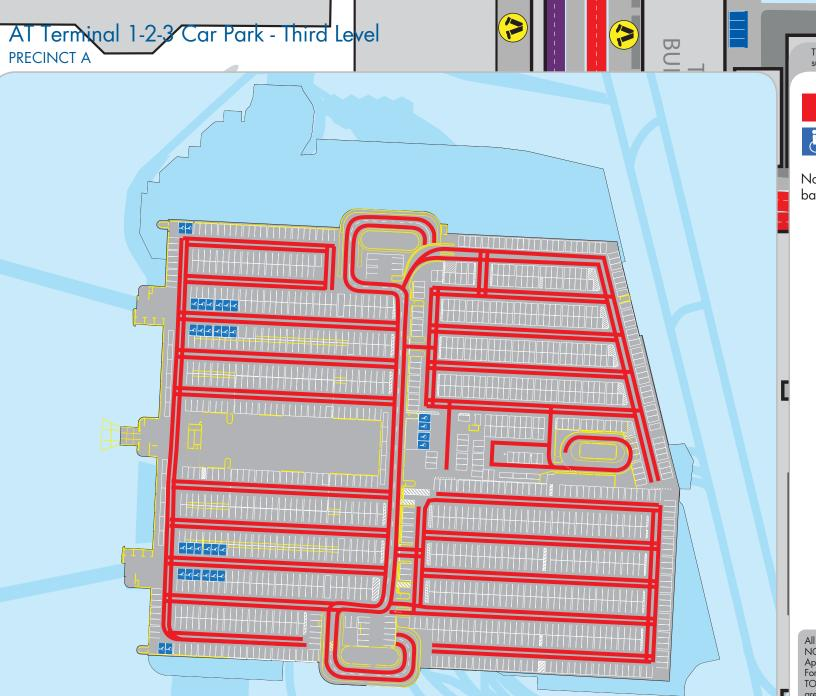
Landside Vehicle Parking Restrictions
Airports (Control of On-Airport Activities) Regulations



At Terminal 1-2-3 Car Park – Drawing 4.3

Multi Level Parking – Second Level – July 2022

A L R P O R T



The colours on the left indicate areas which are the subject of parking control devices.



NO STOPPING AREA



Disabled Parking

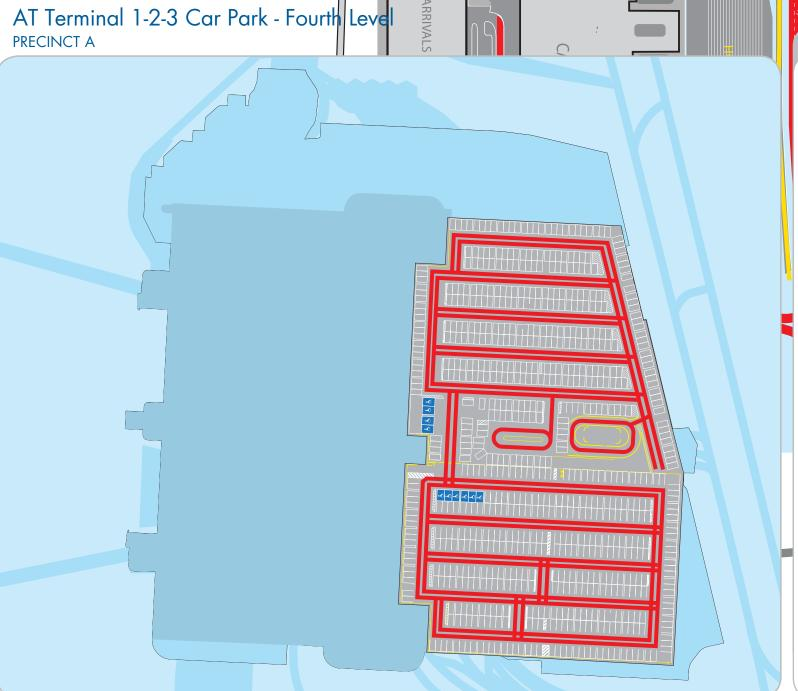
Note: Vehicles must park within marked bays only.

All roads within Melbourne Airport precincts are NO STOPPING areas except where signed.
Applicable to all vehicles including motorcycles.
For security reasons ALL roads are subject to TOW AWAY provisions where vehicles and motorcycles are left unattended.

erminal 1-2-3 Car Park – Drawing 4.3 Multi Level Parking - Third Level – July 2022

Landside Vehicle Parking Restrictions

Airports (Control of On-Airport Activities Regulations



KEY

The colours on the left indicate areas which are the subject of parking control devices.



NO STOPPING AREA



Disabled Parking

Note: Vehicles must park within marked bays only.

All roads within Melbourne Airport precincts are NO STOPPING areas except where signed.
Applicable to all vehicles including motorcycles.
For security reasons ALL roads are subject to TOW AWAY provisions where vehicles and motorcycles are left unattended.

Landside Vehicle Parking Restrictions
Airports (Control of On-Airport Activities) Regulations

At Terminal 1-2-3 Car Park – Drawing 4.3 Multi Level Parking - Fourth Level – July 2022



The colours on the left indicate areas which are the subject of parking control devices.



NO STOPPING AREA



Disabled Parking

Note: Vehicles must park within marked bays only.

All roads within Melbourne Airport precincts are NO STOPPING areas except where signed.
Applicable to all vehicles including motorcycles.
For security reasons ALL roads are subject to TOW AWAY provisions where vehicles and motorcycles are left unattended.

Landside Vehicle Parking Restrictions
Airports (Control of On-Airport Activities) Regulations

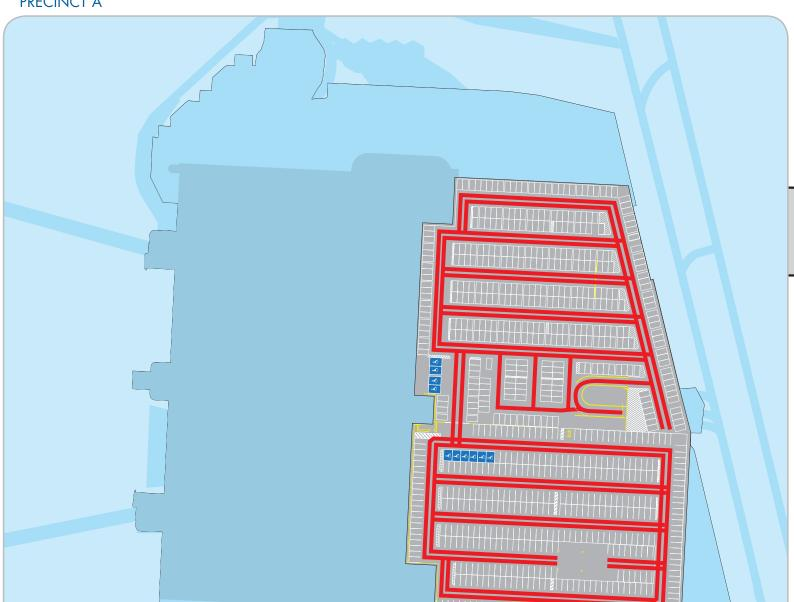
At Terminal 1-2-3 Car Park – Drawing 4.3 Multi Level Parking - Fifth Level – July 2022

ΛΤΤΕΟΙΛΙΝΙΛΙ 1 2 2

MELBOURNE ALR PORT

AT Terminal 1-2-3 Car Park - Sixth Level

PRECINCT A



Landside Vehicle Parking Restrictions
Airports (Control of On-Airport Activities) Regulations

At Terminal 1-2-3 Car Park – Drawing 4.3 Multi Level Parking - Sixth Level – July 2022



The colours on the left indicate areas which are the subject of parking control devices.



NO STOPPING AREA



Disabled Parking

Note: Vehicles must park within marked bays only.



PRECINCT C



The colours on the left indicate areas which are the subject of parking control devices.



NO STOPPING AREA



Bus Only – approved buses only



Taxi Rank – restricted access



UBER Rank – restricted access



Authorised vehicles only



Taxi Holding Area



UBER Holding Area



Disabled parking – 5 minutes

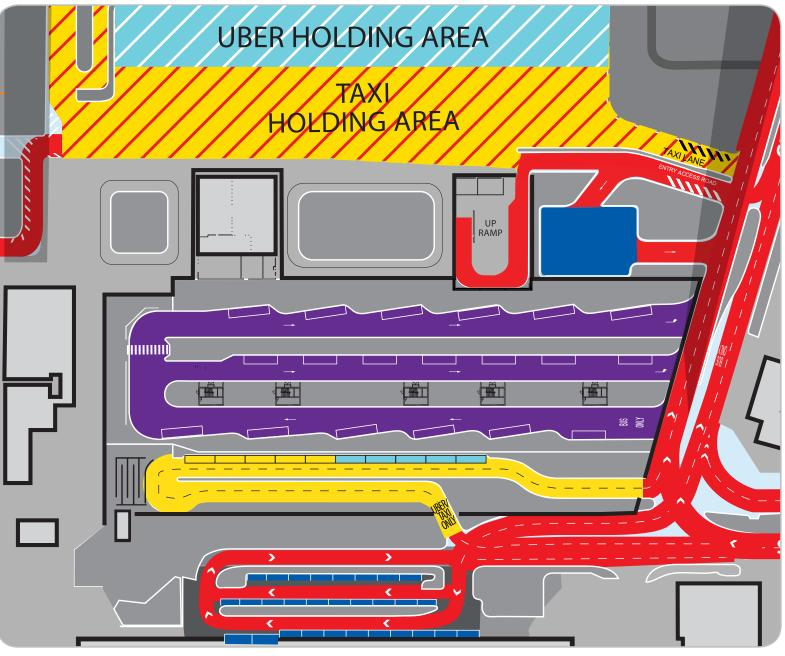


Pedestrian Walkway

All roads within Melbourne Airport precincts are NO STOPPING areas except where signed. Applicable to all vehicles including motorcycles. For security reasons ALL roads are subject to

are left unattended.

TOW AWAY provisions where vehicles and motorcycles



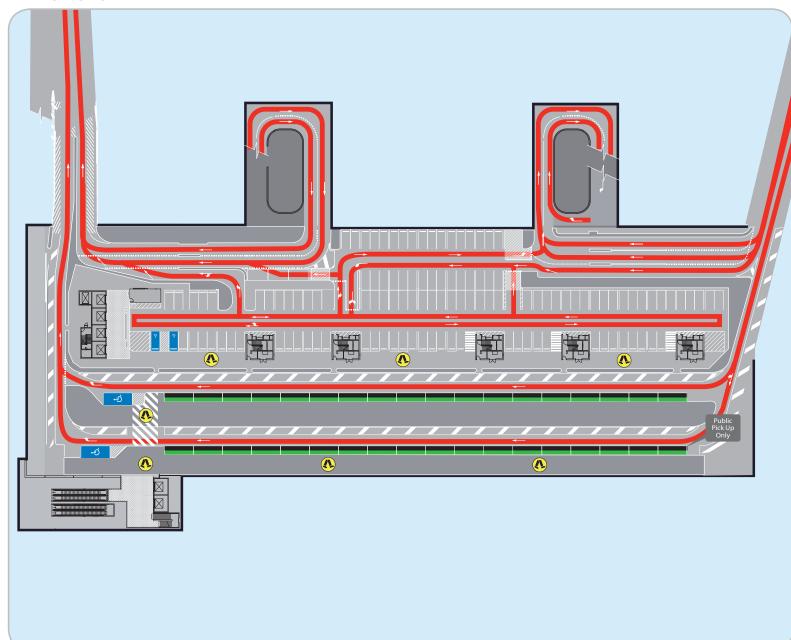
Landside Vehicle Parking Restrictions
Airports (Control of On-Airport Activities) Regulations

At Terminal 4 Car Park - Ground Level Precinct C T4 Roadway – July 2022



AT Terminal 4 Car Park - Level 1

PRECINCT C





The colours on the left indicate areas which are the subject of parking control devices.



NO STOPPING AREA



1 min express public pick up



Disabled parking



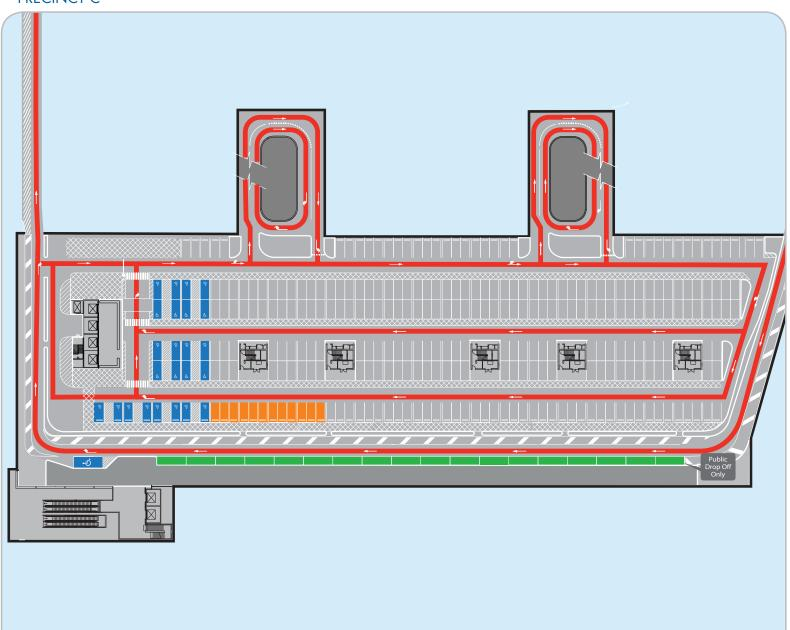
Pedestrian walkway



Rideshare

AT Terminal 4 Car Park - Level 2

PRECINCT C





The colours on the left indicate areas which are the subject of parking control devices.



NO STOPPING AREA



1 min express public drop off



Disabled parking



Pedestrian walkway





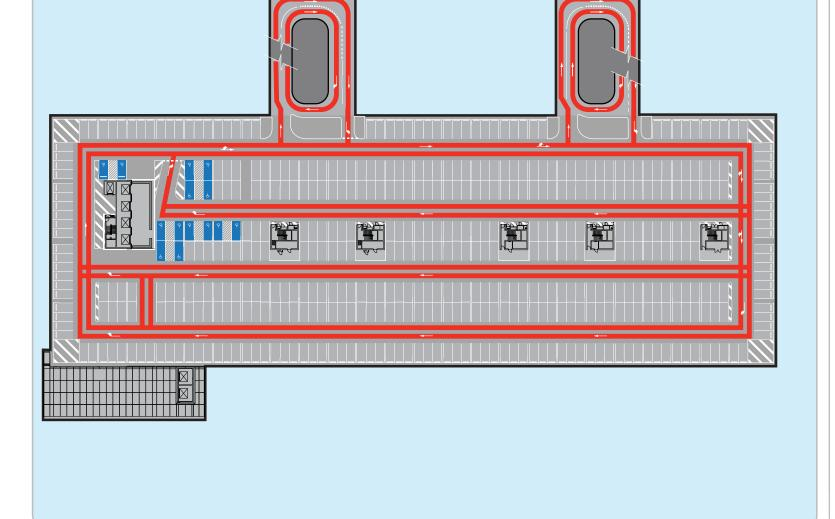
The colours on the left indicate areas which are the subject of parking control devices.



NO STOPPING AREA



Disabled parking



AT Terminal 4 Car Park - Levels 4 - 6

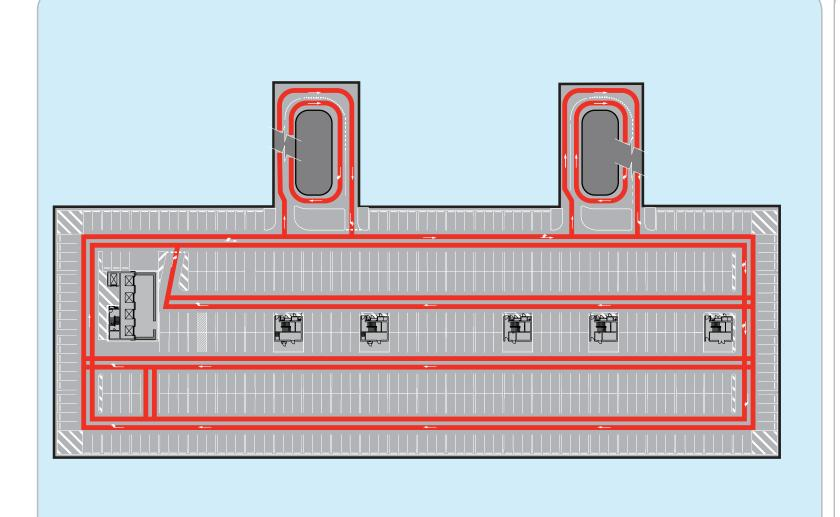
PRECINCT C



The colours on the left indicate areas which are the subject of parking control devices.




NO STOPPING AREA



AT Terminal 4 Car Park - Level 7

PRECINCT C





The colours on the left indicate areas which are the subject of parking control devices.



NO STOPPING AREA



Car Share Parking

